

Spot Assessment 121

- Mainly Grey Box with some Forest Red Gum.
- Disturbed grassland with African Boxthorn



Spot Assessment 123

 Grey Gum - Ironbark community with limited understorey and native grassland



Spot Assessment 125

 Narrow-leaved Ironbark with one Red Gum and disturbed grassland with African Boxthorn



Spot Assessment 122

 Grey Gum, Stringybark and Narrow-leaved Apple with fairly dense Tick Bush in gully



Spot Assessment 124

- Ironbarks with a few Grey Gum
- Thinned and disturbed with few shrubs



Spot Assessment 126

- · Ironbarks with a few Red Gums
- Disturbed



Spot Assessment 127

 Small patch with Grey Box, Forest Red Gum and Prickly-leaved Tea Tree



Spot Assessment 129

 Mainly Ironbarks with a small area of Scribbly Gum at the tip of the gully



Spot Assessment 131

- Looking down into mesic gully.
- Grey Gum and Narrow-leaved Apple for some distance



Spot Assessment 128

 Band of Ironbarks with some Grey Box and Forest Red Gum and a disturbed grassland



Spot Assessment 130

 Scribbly Gum and Narrow-leaved Apple with dense Tick Bush all around upper slope



Spot Assessment 132

- Scribbly Gum, Stringybark and Narrow-leaved Apple
- Disturbed understorey



Spot Assessment 133

- Scribbly Gum and Stringybark
- Disturbed understorey



Spot Assessment 135

- Grey Gum and Ironbark
- Disturbed understorey



Spot Assessment 137

- Strip of Grey Box, Forest Red Gum and Ironbark
- Disturbed grassland



Spot Assessment 134

- Grey Gum and Ironbark
- Disturbed understorey



Spot Assessment 136

• A few Forest Red Gum and Grey Box



Spot Assessment 138

- Grey Gum and Ironbark
- Disturbed understorey



Spot Assessment 139

- Forest Red Gum and Grey Box
- Regrowth disturbed grassland



Spot Assessment 141

• Grey Gum Ironbark and a few Grey Box



Spot Assessment 143

Regrowth Ironbarks with few Grey Gum and areas of Tick Bush



Spot Assessment 140

• Regrowth Forest Red Gum and Grey Box



Spot Assessment 142

• Grey Gum Ironbark thinned in the past



Spot Assessment 144

• Scribbly Gum with Tick Bush downslope




Spot Assessment 145

Ironbarks with one Grey Gum and some shrubs



Spot Assessment 147

Ironbarks thinned



Spot Assessment 149

• No notes




Spot Assessment 146

- Narrow-leaved Apple and Grey Gum along edge of vegetation
- No Ironbarks



Spot Assessment 148

• Ironbarks thinned with Tick Bush downslope



Spot Assessment 150

 Forest Red Gum and Grey Box upslope as part of the vegetation strip



Spot Assessment 151

• Grey Gum - Ironbark thinned



Spot Assessment 153

 Ironbark, Grey Box and Forest Red Gum with cleared understorey



Spot Assessment 155

- Grey Box, Narrow-leaved Ironbark and Forest Red Gum
- Disturbed understorey



Spot Assessment 152

Facing down into Grey Gum - Peppermint mesic gully



Spot Assessment 154

- Grey Gum, Rough-barked Apple and Stringybark in upper gully
- · Fairly disturbed



Spot Assessment 156

• Grey Gum and Ironbark - thinned



Spot Assessment 157

 Mesic gully starts – with Grey Gum and Peppermint.



Spot Assessment 159

 A bit more Forest Red Gum and Grey Box downslope/gully - thinned



Spot Assessment 161

Patch of Prickly-leaved Teatree



Spot Assessment 158

- Fenceline here demarks thinned outer paddock.
- No Grey Gum but Ironbark with scattered Forest Red Gum and Grey Box and dense Tick Bush.



Spot Assessment 160

- Ironbark, Forest Red Gum and Grey Box
- Thinned



Spot Assessment 162

 Grey Gum, Stringbark and Narrow-leaved Apple on ridge and in gully



Spot Assessment 151

• Grey Gum - Ironbark thinned



Spot Assessment 153

 Ironbark, Grey Box and Forest Red Gum with cleared understorey



Spot Assessment 155

- Grey Box, Narrow-leaved Ironbark and Forest Red Gum
- Disturbed understorey



Spot Assessment 152

Facing down into Grey Gum - Peppermint mesic gully



Spot Assessment 154

- Grey Gum, Rough-barked Apple and Stringybark in upper gully
- · Fairly disturbed



Spot Assessment 156

· Grey Gum and Ironbark - thinned



Spot Assessment 157

 Mesic gully starts – with Grey Gum and Peppermint.



Spot Assessment 159

 A bit more Forest Red Gum and Grey Box downslope/gully - thinned



Spot Assessment 161

Patch of Prickly-leaved Teatree



Spot Assessment 158

- Fenceline here demarks thinned outer paddock.
- No Grey Gum but Ironbark with scattered Forest Red Gum and Grey Box and dense Tick Bush.



Spot Assessment 160

- Ironbark, Forest Red Gum and Grey Box
- Thinned



Spot Assessment 162

 Grey Gum, Stringbark and Narrow-leaved Apple on ridge and in gully



Spot Assessment 163

 Upper ridge is rocky with Narrow-leaved Apple and Tantoon overhang



Spot Assessment 165

· Dense Tick Bush and Ironbark upslope



Spot Assessment 167

Just Ironbark and Tick Bush



Spot Assessment 164

 Gully with Grey Gum and Narrow-leaved Apple not really mesic here (no Grey Myrtle)



Spot Assessment 166

 Facing downslope – Forest Red Gum extends down into Tick Bush



Spot Assessment 168

- Forest Red Gum Ironbark from here to road
- Can see Grey Gum downslope.
- All around is Broad-leaved and Narrow-leaved Ironbark with Tick Bush.



Spot Assessment 169

 Upper edge of Grey Gum, Stringybark, Narrowleaved Apple and Scribbly Gum



Spot Assessment 171

 Broad-leaved and Narrow-leaved Ironbark with dense Tick Bush



Spot Assessment 173

Grey Gum - Ironbark



Spot Assessment 170

• Upper edge of gully with Grey Gum and Peppermint



Spot Assessment 172

• Ironbark, but no Grey Gum really



Spot Assessment 174

Grey Gum, Stringybark, Narrow-leaved Apple meets Ironbark



Spot Assessment 175

 Grey Gum Narrow-leaved Apple and Stringybark along upper edge of gully



Spot Assessment 177

 Grey Gum, Stringybark and Narrow-leaved Apple comes further up gully with some Ironbarks at upper edge



Spot Assessment 179

• Grey Gum – Narrow-leaved Apple up gully



Spot Assessment 176

• Peppermint comes right up gully



Spot Assessment 178

• All Grey Gum - Stringy not Ironbark



Spot Assessment 180

• Patch of Grey Gum - Ironbark



Spot Assessment 181

Grey Gum, Stringybark and Narrow-leaved Apple to edge



Spot Assessment 182

• Some Grey Gum - Ironbark along edge



Spot Assessment 183

 Possibly add as patch of Grey Box - Forest Red Gum – Ironbark



Spot Assessment 184

• Ironbark - Stringybark



Spot Assessment 185

- Ironbark and Stringybark with some Grey Box and Forest Red Gum
- Open and grassy



Spot Assessment 186

- Ironbark and Stringybark with dense Cassinia
- Small patch of Woollybutt upslope



Spot Assessment 187

Grey Gum, Narrow-leaved Apple and Stringybark



Spot Assessment 189

 Peppermint gully - a bit mesic but quite open with a flat rocky bed



Spot Assessment 191

 Scribbly Gum and Red Bloodwood with Tick Bush and Tantoon - on top of ridge



Spot Assessment 188

Peppermint starts



Spot Assessment 190

• Some Red Bloodwood on slope



Spot Assessment 192

· Stringybark and Ironbark upslope



Spot Assessment 193

Scribbly Gum, Grey Gum and Red Bloodwood



Spot Assessment 195

• Peppermint comes up gully



Spot Assessment 197

 Riparian vegetation with Grey Gum, Peppermint and Rough-barked Apple




Spot Assessment 194

Scribbly Gum and Bloodwood



Spot Assessment 196

Grey Gum and Narrow-leaved Apple



Spot Assessment 198

- Grey Gum RB Apple.
- No Peppermint




Spot Assessment 199

Upslope is Red Gum and Stringybark



Spot Assessment 201

 Facing south along the slope is Grey Gum and Ironbark in dense She-oak Forest



Spot Assessment 203

· Facing southeast into the creek with Peppermints



Spot Assessment 200

• Facing east is Grey Gum, Stringybark and Ironbark



Spot Assessment 202

Drop off with Blackbutt and She-oak



Spot Assessment 204

 Peppermint gully, Blackbutt along gully top, Grey Gum, Ironbark and Tick Bush upslope



Spot Assessment 205

Facing north in creek bed, showing the Peppermint vegetation



Spot Assessment 207

- Blackbutts to top of gully
- Tick Bush, Grey Gum and Ironbark above gully



Spot Assessment 209

- Dense Tick Bush, Grey Gum and Stringybark downslope
- Open Red Gum Stringybark upslope along road



Spot Assessment 206

- · Facing southwest.
- Still Peppermint in creek with Blackbutt on slopes

No photo

#### Spot Assessment 208

 Facing east into dense She-oak with mainly scattered Grey Gum and Stringybark



Spot Assessment 210

• Dense Tick Bush downslope



Spot Assessment 211

• Facing south into the Red Gum vegetation



Spot Assessment 213

Glossy Black Cockatoo chew cones



Spot Assessment 215

Trim Greenhood



Spot Assessment 212

 Facing south into Stringybark, Forest Red Gum, Wattle, She-oak and Tick Bush



Spot Assessment 214

 Facing east into open forest of Grey Gum, Stringybark and Ironbark with Wattles, She-oak and a grassy groundcover



Spot Assessment 216

• Termite mound – potential goanna habitat



Spot Assessment 217

Glossy Black Cockatoo chew cones



Spot Assessment 219

Glossy Black Cockatoo chew cones



Spot Assessment 221

- The creek at the northeastern corner of the Peel Street site
- Creek approximately 10m by 1.5m



Spot Assessment 218

Glossy Black Cockatoo chew cones



Spot Assessment 220

- Grey Gum, Stringybark and Ironbark
- Slope is dense with She-oak and Tick Bush



Spot Assessment 222

• Peppermint vegetation across the gully



Spot Assessment 223

- Nodding Greenhood (with closed flower)
- · Peppermints also come up to the top of the gully



Spot Assessment 225

Grey Gum, Ironbark and Stringybark



Spot Assessment 227

Termite mound – potential goanna habitat



Spot Assessment 224

 Narrow-leaved Apple, Red Bloodwood, Stringybark, with Flaky-barked Tea-tree and Tick Bush heath



Spot Assessment 226

• Peppermint coming up the top of the gully here



Spot Assessment 228

- Facing down the gully
- Possible Grey Gum, Stringybark and Narrow-leaved Apple band – a few Narrow-leaved Appled



Spot Assessment 229

- Creek in the southeastern corner of Peel Street site.
- Creek is rocky with flow about 1m by 0.5m.
- No Peppermint but Rough-barked Apple Probably lost Peppermint at last bend.



Spot Assessment 230

 Facing west there is dense Tick Bush, Stringybark and Ironbark



Spot Assessment 231

 Facing north along track; to the west is Tick Bush, Wattle and She-oak and to the east is Grey Gum Stringybark and Ironbark



Spot Assessment 232

 Facing north with dense Tick Bush to west and dense She-oak to east.



Spot Assessment 233

Wombat burrow with poo



Spot Assessment 234

• Facing southwest into Grey Box and Red Gum



Spot Assessment 235

 Facing southeast into open Grey Box - Forest Red Gum woodland with dense Weeping Grass



Spot Assessment 237

 Facing north showing Kangaroo Grass with scatters and patches of Tick Bush, Wattle, She-oak and other shrubs (*M. styphelioides*, *Hakea sericea*)



Spot Assessment 239

Dense She-oak, Stringybark and Tick Bush at this location



Spot Assessment 236

 Facing west showing Grey Box - Stringybark with scatters and patches of Blackthorn, Wattle and She-oak in native grassland



Spot Assessment 238

 Facing west into Forest Red Gum - Grey Box vegetetaion



Spot Assessment 240

 Facing east into dense Tick Bush with Stringybark, Wattle and She-oak



Spot Assessment 241

 Facing west is an open area along the Peel Street site boundary with Stringybark Narrow-leaved Geebung, and a grassy sedgey groundcover



Spot Assessment 243

 Facing south, showing termite mound with dense She-oak and scattered Stringybark down to creek



Spot Assessment 245

 Native grassland with scatters and patches of Wattle, Blackthorn and She-oak



Spot Assessment 242

- Facing north
- Just walked the Tick Bush edge with meander



Spot Assessment 244

No canopy in western direction from about here



Spot Assessment 246

Disturbed Swale passes through northwestern corner of the Peel Street site



Spot Assessment 247

Facing west showing the drainage swale continuing onto the adjoining property



Spot Assessment 249

 One or two regrowth Forest Red Gum in the southwestern corner of the Peel Street site



Spot Assessment 248

• Limited to no trees in the western end of the Peel Street site



Spot Assessment 250

 Facing east showing a few Forest Red Gum and Grey Box starting and continuing to the east

# Appendix E

# 'Over-the-Fence' Assessments (SLR Consulting)



#### Spot Assessment 1

• Forest Red Gum - Grey Box - Ironbark strip

#### Spot Assessment 2

- Forest Red Gums along drainage ditch
- · Limited understorey and exotic grasses



# Spot Assessment 3

 Exotic pasture with a few Forest Red Gums along drainage ditch

# Spot Assessment 4

 Forest Red Gum - Grey Box with scattered native understorey, regrowth eucalypts and disturbed ground cover. Probably native groundcover but scattered and patchy.



#### Spot Assessment 5

 Forest Red Gum - Ironbark with disturbed native understorey

### Spot Assessment 6

• Forest Red Gum with native understorey